



## AUATBL

## Issue3.1a [2022/05/03]

Page 1/4

## **1°/ GENERAL – ENVIRONMENT**

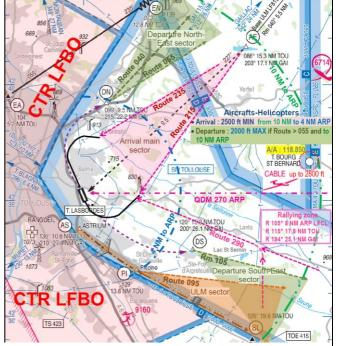
- \*Noise abatement over surrounding towns and villages requires routes with recommended reporting points for departure and arrival, to use a non-standard (about height and geometry) traffic pattern avoiding to fly over defined areas, etc. [Cf. VAC LFCL & Environmental quality charter].
- Adjust power in order to mitigate noise down to the ground surface.
- Avoid requesting *opposite clearance* other than to leave ACFT traffic pattern at the end of Crosswind leg RWY15 or to enter abeam the Pechestier castle.

### Controlled Aerodrome within class G

- Under TMA TOULOUSE (1.2D 4.3E) and nearby CTR LFBO: risk of intrusion, squawk 7000+ALT.
- ULM Base <u>LF8154</u> ST LIEUX LES LAVAUR 5.5 NM 040° AE outbound, traffic pattern at 900 AMSL - SW, do not fly over AD at Z < 1500 ft.
- Aerobatics zone 6714 [2000 < Z < 4000].
- T.BOURG ST BERNARD AD (LFIT): messages on A/A FREQ must not be transmitted during glider winching, do not fly over AD at Z < 3000 ft.

## Wind/turbulence/illumination

- QFU 334 : frequent/strong crosswind;
- QFU 154 : "Autan" wind 130°-140° on surface, 120° at altitude, strong gusts ;
- Wind shear and downdrafts at both QFU when the wind is over 15 kt ;
- Downgraded illumination of AD facilities and neighbourhood around sunset time [due to shadow of hills located westward]: not easy to get AD facilities in sight while joining from the East.
- ★Obstructions on extended RWY axis at QFU 334 : trees, bridge, street lights, gantry, hangar climb initially with the best slope performance; at QFU 154 : dike, trees, buildings.
- Bird and animal strikes: a number of birds (heron, egret, etc.) are nesting on the Hers riverbank located westward – ground animals may go by (rabbits, roe deer, red deer, wild boar, etc.).
- Visibility/clouds: risk of unpredicted or very short term occurrence of seasonal significant weather and phenomena (Sc at low height, St, BR, FG, etc.) [AD facilities extending on a marshy soil by a river].
- \* Heavy and diverse traffic within a constricted airspace
- Departure : remain carefully listening to TWR frequency to 10 NM ARP outbound ;
- <u>Arrival</u> : collect ATIS and listen to TWR frequency prior 10 NM ARP inbound then call on TWR as soon as possible or say position and intentions in A/A;
- Holding pattern overhead AD recommended 2500 < Z < 3000 ft (TMA 1-2 lower limit) ; risk of collision within the zone SL-DS-St Sernin lake and vicinity of traffic patterns increases at noon, late afternoon, WE and A/A :
- Comply with published routes and patterns [DEP, ACFT pattern, AS-PI bidirectional route, ULM pattern];
- Beware of simultaneous use of parallel runways (unpaved RWY for ULM only):
  - Longitudinal offset between thresholds, various velocities for ACFT and ULM ;
  - Final approach slope down to unpaved RWY steeper than to the paved RWY according to PAPI ;
  - Take care to stick to the extended RWY axis on the final approach path as well as initial upwind.



## ICARUS LFCL

#### Issue 3.1a [2022/05/03]

Page 2/4

## 2°/ ARRIVAL – LANDING

# With haze and/or late afternoon, spotting traffic and localizing AD facilities aren't easy !

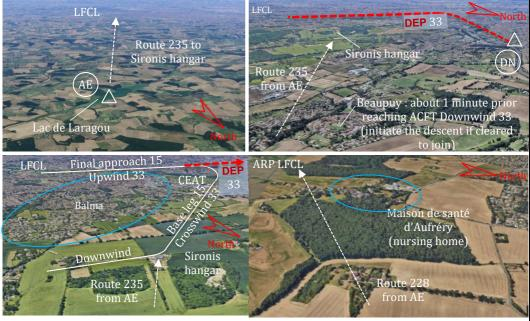
- Switch ACFT/ULM lights ON (strobes, position, taxi and landing) to improve visibility to others ;
- Plan to join overhead AD facilities at 2500 AMSL, by requesting QDM from TWR if needed ;
- Spot the "Cité de l'Espace" theme park [Ariane 5 rocket to the left of a white irregular shaped building] or the white radome close to AS (for ULM).

#### Aircrafts and helicopters

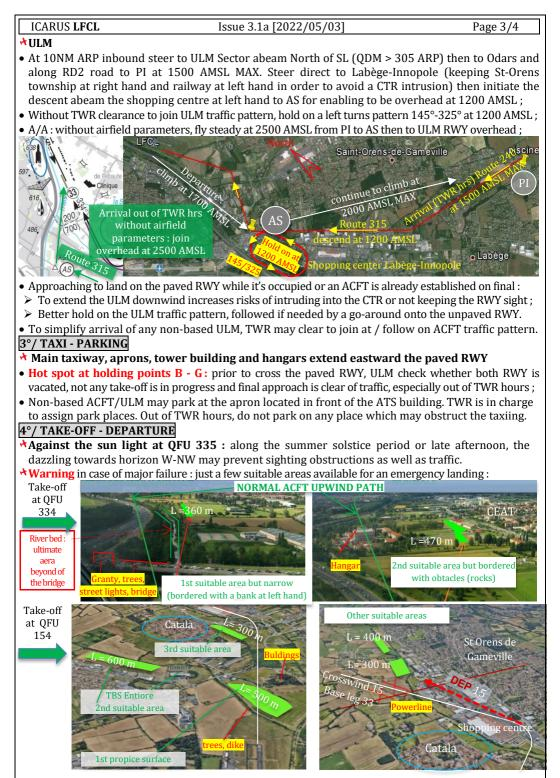
- At 10 NM ARP inbound, maintain 2500 AMSL MIN to 4NM ARP (i.e. about 1 mn prior to initiate entering the traffic pattern) then descend at 2000 AMSL;
- Without clearance to join, do not decend and steer to AD overhead (holding pattern) ;
- Arriving from a sector southwards QDM 270 ARP, for a safer crossing with ACFT flying to DS outbound, steer to the rallying zone located N of SL point, S-E of Lanta village and N-E of Lac St-Sernin then request to join Downwind RWY 15 or Base leg RWY 33 (Route 290) (such an *opposite clearance* may be rejected or subject to delay);



- Closely stick to published tracks of ACFT base leg as well as to final approach as much as possible. If needed, extend downwind leg to ensure a visual separation to preceding traffic.
- **Warning :** once established on ACFT final approach path, watch ULM which may cross the paved RWY between holding points B G, especially out of TWR hours.



**Sironis hangar** is the appropriate reporting point for initiating Downwind RWY 33 or Base leg RWY 15 of the ACFT traffic pattern. **Warning:** the direct route from AE to AD facilities passes very close to the Maison de santé d'Aufréry (nursing Home).



#### **HULM**

- Taking off the paved RWY at :
- > QFU 334: shortly airborne join to the crosswind leg of the ULM traffic pattern ;
- > QFU 154 : whenever calm wind/hot OAT conditions, taxi holding point D for enabling 2000 AMSL over AS.
- Whatever QFU and RWY strip being used for taking-off, steer airborne direct to AS climbing at 1700 AMSL or higher (after flying on a traffic pattern if needed) then steer direct to PI continuing to climb at 2000 AMSL MAX;
- Avoid both the sector of ACFT Crosswind leg RWY 15, Downwind legs and DEP route to DS outbound ;
- For higher altitude at or beyond of PI (for instance to get a height margin in case of engine failure) : either fly within ULM sector (Route > 095) or beyond of 10 NM ARP.
- Warning to any ULM reporting overhead PI at 3 minutes to AS (beware of reported altitude), to CTR LFBO limit between AS and PI as well as to ACFT inbound/outband traffic (right hand priority).
- Aircrafts and helicopters
- <u>DEP RWY 15 via DS</u> : after the first turn, avoid to overfly Catala village at left hand as well as St Orens township at right hand then initially steer direct to the Lauzerville water tower (route 100). After passing overhead DS : Route > 105 at 2000 AMSL MAX to 10NM ARP outbound;
- Warning onto opposite ACFT inbound traffic cruising at 2500 AMSL MIN to Pechestier castle either to AD overhead as well as onto ULM traffic between PI AS and within the ULM sector.



- <u>DEP\_RWY\_33 via\_DN</u>: while flying over expressway A68 and beyond, caution to ACFT inbound traffic within arrival main sector at 2500 AMSL MIN approaching 4 NM ARP for lower at 2000 AMSL.
- Passing overhead DN and abeam Beaupuy village at right hand, fly steady at 2000 AMSL MAX to 10 NM ARP outbound in case of a Route > 055.



## ACKNOWLEDGEMENTS

ICARUS (Informations Complémentaires d'AéRodromes-and Recommendations (Editor's note) Utiles à la Sécurité) is an initiative of Commission Prévention Sécurité of the French Aeronautical Federation (FFA), led by Comité Régional Aéronautique Nouvelle Aquitaine (CRA 10). The information is provided on an as-is basis and is non-comprehensive. It will be updated when possible. It complements the French aeronautical information publication (AIP), NOTAM and Sup AIP published for flight preparation. It is not a substitute. Images from Geoportail, the SIA [in effect for the date of publication] and Aéroclub du CE Airbus opérations Toulouse (ACAT). For vocabulary and abbreviations, please refer to those used in the French AIP (SIA-Preflight briefing-Atlas VAC France-General GEN21).

This complementary information is derived from Book 1 and 2 of Guide des bonnes pratiques LFCL edited by Association des Usagers de l'Aérodrome de Toulouse Balma Lasbordes (AUATBL) [<u>https://acat-toulouse.org/informations-acat/auatbl-page Sécurité Terrain</u>] (QR code page 1).